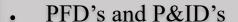


Using Light Detection and Ranging (LiDAR) for Facility Compliance

Mapping



- Plant As Built Drawings
- Design On-Site Walk-Throughs
- Piping Sections & Isometrics
- Civil and Structural Design
- **Electrical and Instrumentation**
- 3D Facility Modeling
- 3D Piping



- Construction
- Pipeline GIS and System Maps
- Plot Plan
- Mapping & Alignment Services
- **Document Management Consulting**



### The Incentive

**Asset Ages** 





### **Case Studies**

Ways to adapt technology to meet the needs of producers



**Aerial Imagery** 



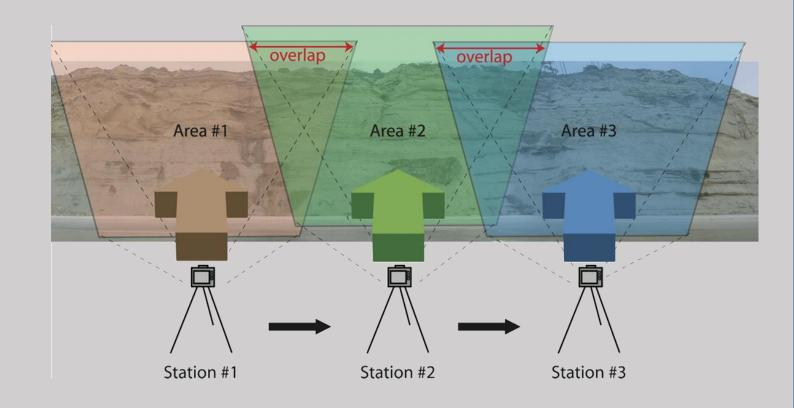
**Laser Scanning** 





### What is Laser Scanning & LiDAR

- Light Detection and Ranging (LiDAR)
- Analogous to RADAR, but using a different part of the electromagnetic spectrum.
- LiDAR uses the laser to illuminate a target and then analyzes the reflection.
- The narrow laser beam makes it possible to map objects with a high degree of resolution.





## 3D Scanning/LiDAR

- A remote technology that measures the distance by illuminating a target with a laser and analyzing the reflected light.
- Developed in the 1960's NASA used Lidar to map the surface of the moon during the Apollo 15 mission in 1971.
- Only within the last 10 years has LiDAR/ 3D scanning started to become accepted and used in commercial industries.

• In AutoCAD 2013 point clouds were first able to be imported, and in AutoCAD 2017 point clouds are now fully utilized.



**Purchased Assets** 

## What and Why

 Purchased Production Assets and Missing Documentation.

 Internally the client is committing to a safer work environment for employees and contractors.

• Identify hazardous areas and produce site specific documentation.

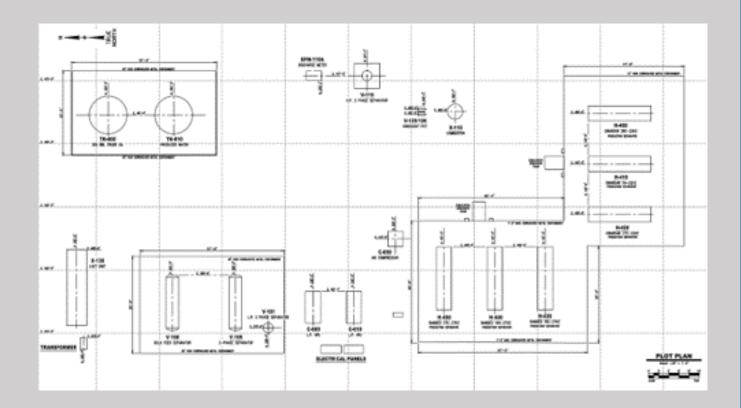




Why Laser Scanning was the Best Option

### Meeting Most Needs

- Plot Plan
- Equipment Models and Information
- Piping Models
- Electrical Area Classifications
- SPCC Plan
  - Potentially P&IDs





**Laser Scanning vs. Other Methods** 



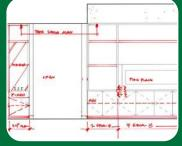
#### Deliverables

• Plot Plan, Electrical Area Classification, 3D CAD Model, As – Built Grading Information.



#### Field and Office Time (One Person)

- Laser Scanning- 3 Production sites per day Field Time, 5 sites finished per week.
- Conventional Method 2 Days per site, 1 site finished per week.



#### Accuracy

- Laser Scanning Within ¼" without missed information
- Conventional Method Within 1" and commonly missed vital information.



Demo





**Cost Effective Methods of Generating Information** 







### Drone

- Weather Dependent
- 6" Accurate
- Requires Contractor

# Google

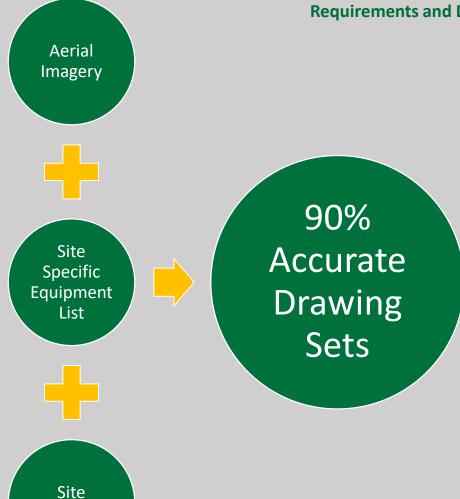
- Very Inexpensive
- Imagery can be years out of date.
- 3' Accuracy
- No Contractor Required

### Satellite

- 6" 3' Accuracy
  Dependent of Cost
- No Contractor Required
- Range of Prices



**Requirements and Deliverables** 



Knowledge


**Plot Plans Electrical Area Classifications** Generic P&ID Packages

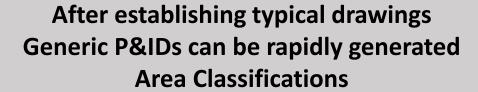



**What is Possible** 





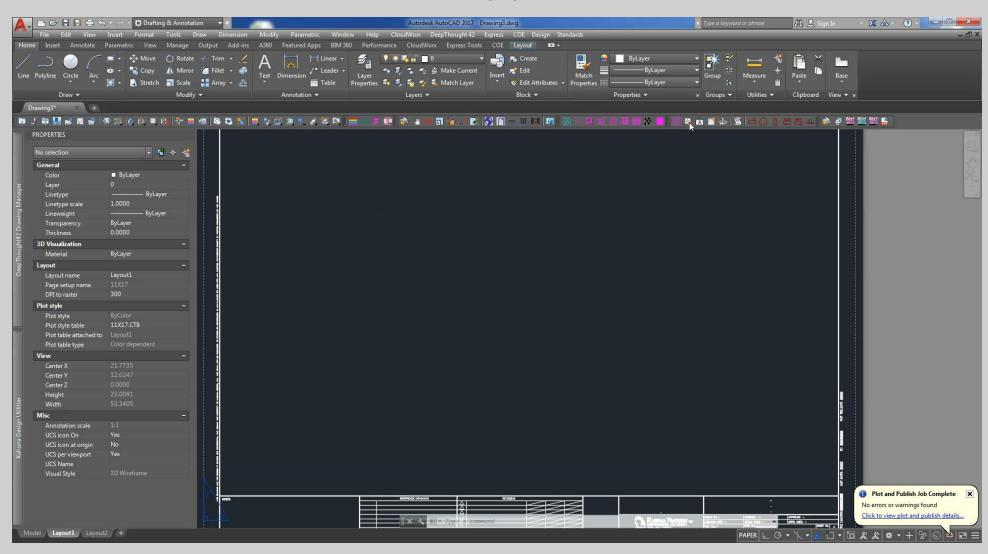









Demo





### Questions



CONTACT:

Matt Anderson Manager of Laser Scanning

303-407-3124 (Direct) 720-840-8844 (Cell)

MAnderson@KahunaUSA.com

Mike Phillips Vice President, Design & Drafting

720-889-9989 (Direct) 303-475-5123 (Cell)

MPhillips@KahunaUSA.com

www.KahunaUSA.com

